



#### National Weather Service Newport/Morehead City



Advanced SKYWARN Online Training 2020



#### By: Erik Heden erik.heden@noaa.gov



## Welcome To Our Third Year Of Online Classes



- You can download our presentation via our website if you have trouble. Visit: <u>https://www.weather.gov/mhx/MHXSkywarn</u>
- Both your audio and video will come through your PC/mobile device.
- We will send you a certificate of completion soon to the email you registered with. If you made a mistake with your email, you won't be getting a certificate!



#### **This is Advanced SKYWARN**



- You should have already taken a Basic SKYWARN Class.
- This material is more in depth and is highly detailed.
- If you haven't taken a Basic Class yet, enjoy this class but PLEASE follow-up with our basic training afterwards.



#### **Future Classes**





 We hold 4 SKYWARN classes throughout the year. Basic Spring, Basic Winter, Flood/Tropical SKYWARN, Advanced SKYWARN.

 We will always post future class information on our website weather.gov/newport at the top of the page. Also, we will post it on Facebook.

 Our goal is that you report to us year round (snow, hail, high winds, etc).

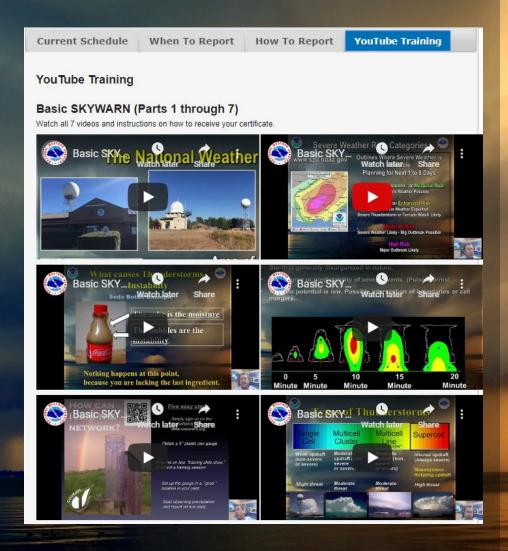


## **Keep Current**



#### Bookmark weather.gov/mhx/ MHXSkywarn

- You can find YouTube training for both winter and spring skywarn
- You can also refresh yourself on when and how to report along with the current schedule

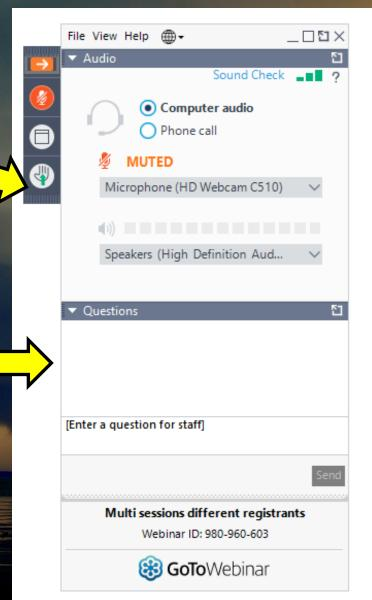




## **Asking Questions**



- Throughout this class we will answer questions you have. If you raise your hand I will call on you and you can use your mic to ask a question. I will unmute your line.
- If you don't have a mic or don't want to ask in front of everyone, just send the questions through the webinar window (see right)









- National Weather Service Overview
- SKYWARN Facts/Review Spotter Procedures
- Radar principles
- Radar velocity and reflectivity
- Dual pol radar
- CAPE and instability
- Precipitable water and wind shear
- Supercell Thunderstorms and Tornadoes
- Squall Lines and Bow Echoes

# National Weather Service - Nationwide





# **Our Local Office**



Eastern part of North Carolina

Includes: Land areas, inland rivers, sounds, and adjacent ocean

Other parts of the state covered by other local offices (Raleigh, Wilmington, etc)





# Open 24/7/365











Hurricane Florence

Staff here for 3 to 7 days

Our building is designed to withstand storms

We stay when the weather is bad



## Our Website

#### weather.gov/newport



Weather information from past events, current weather, and forecast

Explore the website and bookmark or save what you like

Go in depth as much as you need





# 7- Day Forecast

#### weather.gov/newport



#### **Detailed Forecast**

	Today	Mostly cloudy, with a high near 54. Light northwest wind.
Sky cover	Tonight	Mostly cloudy, with a low around 38. West wind 5 to 7 mph.
	Wednesday	Sunny, with a high near 60. Northwest wind 7 to 9 mph.
High/low temperatures	Wednesday Night	Mostly clear, with a low around 38. Light north wind.
	Thursday	Sunny, with a high near 60. Light and variable wind becoming northwest around 5 mph.
	Thursday Night	Partly cloudy, with a low around 44.
——————————————————————————————————————	Friday	Mostly sunny, with a high near 67.
	Friday Night	Mostly cloudy, with a low around 48.
	Saturday	A chance of showers. Mostly cloudy, with a high near 64. Chance of precipitation is 50%.
Chance of precipitation	Saturday Night	A chance of showers. Mostly cloudy, with a low around 44. Chance of precipitation is 50%.
*•	Sunday	Partly sunny, with a high near 58.
* • •	Sunday Night	Mostly clear, with a low around 39.
	Monday	Sunny, with a high near 60.

#### Extended Forecast for New Bern NC



High: 54 °F

Low: 38 °F High: 60 °F Low: 38 °F

High: 60 °F

Low: 44 °F

High: 67 °F

Low: 48 °F

High: 64 °F







 SKYWARN is a National volunteer program run by the National Weather Service

 SKYWARN's goal is to provide NWS with "Ground Truth Reports" of significant weather







- Real time reports assist the National Weather Service in our warning decisions.
- Helps forecasters gauge how severe a storm is.
- Your information may be the reason a warning is issued, and/or provides <u>credibility</u> to a warning.
- You could help provide the citizens of your community with potentially <u>life-saving</u> information.
  - SKYWARN provides a backbone of emergency communications.
  - The trained eye of the storm spotter is still our greatest asset!





## What to Report Tornadoes Hail



# Flash Flooding

Funnel Clouds

NOAA

# Storm Damage

# Wind Speed Rainfall Amts

# Mydol make my report Call the Spotter Hotline:

# 1-800-889-6889 Note: This is specific to Eastern NC. Outside the area follow future info sent to you!

This is a special number only for spotters and rings directly to us!

- 1. Who you are: Trained Skywarn Spotter
- 2. What you saw (funnel cloud etc.)
- 3. Where you saw it (Newport).

REPORTS

ONLY

4. When you saw it (6:45 P.M.) or 5 minutes ago, etc.

REPORTS

# REAL Spotters can belp save lives by Making their reports

#### Email US!!!

REPORTS ONLY!

Wxobs.mhx@noaa.gov Note: This is specific to Eastern NC. Outside the area follow future info sent to you!

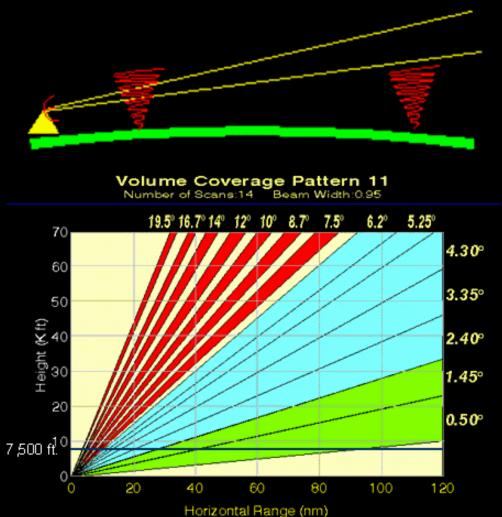
- 1. Who you are: Trained Skywarn Spotter.
- 2. What you saw (large trees down. More than a few. 70 mph winds estimated)
- 3. Where you saw it (1 mile east of Beaufort)
- 4. When you Saw it (2:35 PM)

REPORTS ONLY!



#### **Basic Radar**





Phenomena of similar sizes are not necessarily resolvable at near and far ranges.

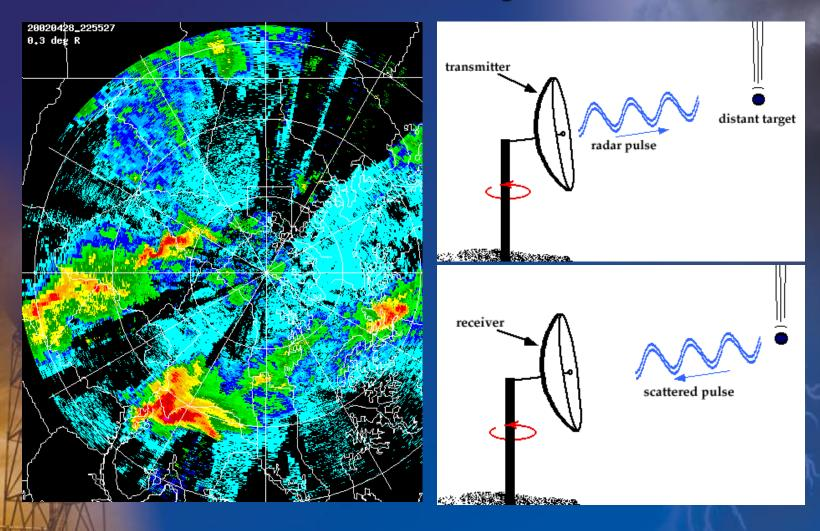
A 7,500 ft. circulation is easily resolved at 20 - 30 nautical miles, but the same circulation cannot be seen by the radar 100 nautical miles away.

Copyright 2000 Oklahoma Climatological Survey. Portions from the National Weather Service/Operational Support Facility.



# Reflectivity



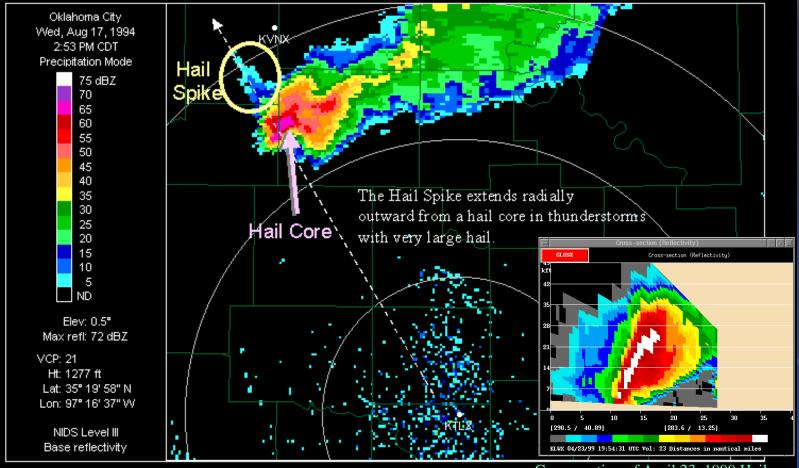




#### **Hail Indicators**



#### Three-Body Scatter Spike/Hail Spike Example



Copyright 1999 Oklahoma Climatological Survey

Cross-section of April 23, 1999 Hail Storm over Northern Virginia




#### **Doppler Winds**

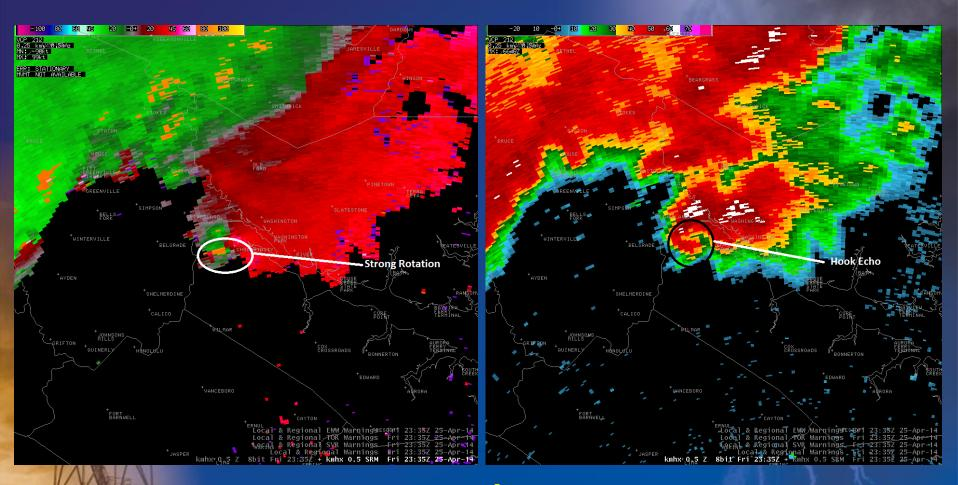


Particles moving away from the radar appear red

 Particles moving toward the radar appear green





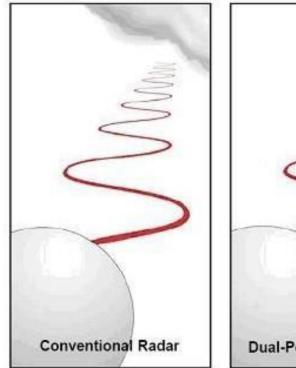



April 25<sup>th</sup>, 2014 EF-3 Tornado Near Chocowinity




#### **Dual Polarization**















#### **Biological Scatterers**

- Birds, insects, bats, anything else alive that flies...
- Complex, irregularly-shaped
- Often mixed types • What dominates signal?





#### **Correlation Coefficient (CC)** 0.0 < CC < 1.0



Fraction of "perfect" consistency between H & V

<u>Non-Meteor</u> (birds, insects)	<u>Meteor (Non-</u> <u>Uniform)</u> (hail, melting snow)	Meteor (Uniform) (rain, snow, etc.)
	Hail	8.0 mm 7.4 mm 5.8 mm 5.3 mm 3.5 mm 2.7 mm
H & V not consistent	H & V sort of consistent	H & V nearly consistent
Low CC (< 0.8)	Moderate CC (0.80 to 0.97)	High CC (> 0.97)

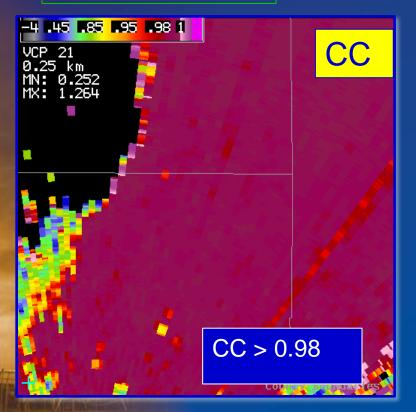


## **Correlation Coefficient (CC)** 0.0 < CC < 1.0

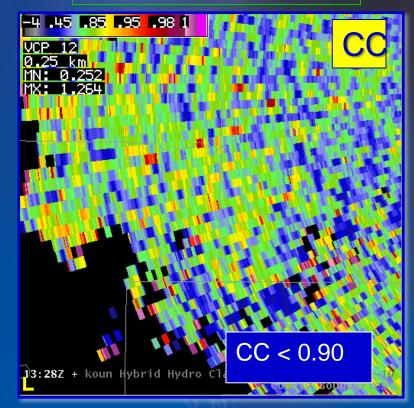


Fraction of "perfect" consistency between H & V

#### How about this?




#### How about this??





#### **Bird Migration and Rain**

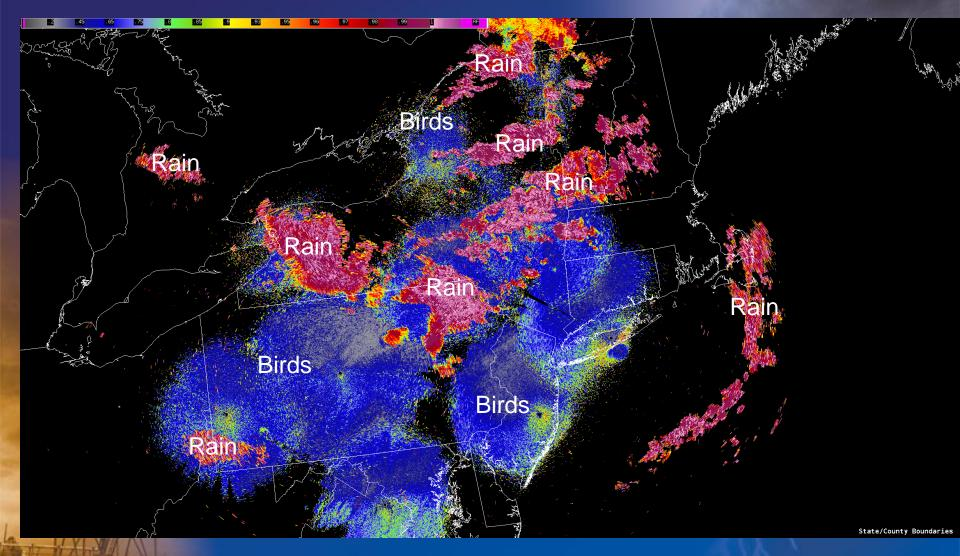




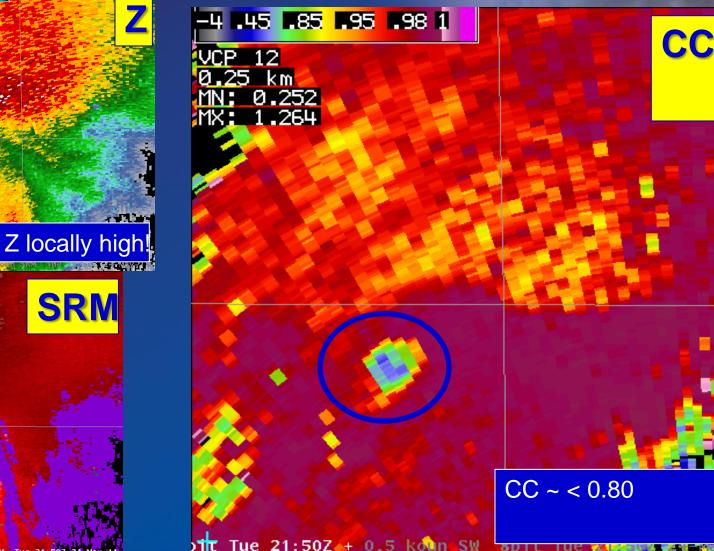


#### **Bird Migration and Rain CC**





#### What Dual-Pol Base Data Does Former NOAA **Meteorologists**



VCP 12 0.25 km, 0.5dAz MN: -123kt

8bit Tue 21:50Z -100 50 20 20 50 100

-20 -0+ 20 40 60

25 km, 0.5dAz <: 67dBZ

JCP 12



TRK: 234° 37.4kt 1T FROM 19:24Z

1X: 122kt

8bit Tue 21:50Z + 0.5 koun SRM Tue 21:50Z 24-May-1



#### Why are we so concerned with Thunderstorms?



- Lightning
- High winds
- Heavy rain
- Hail
- Tornados Flash flooding





## What is a Severe Thunderstorm?

- A thunderstorm that produces
  - Wind gusts of 58 mph or more and/or
  - Hail 1" in diameter or larger.
  - Statistically, structural damage begins with winds > 58 mph.
    - Keep in mind: all thunderstorms have lightning and are dangerous.





#### **Thunderstorm Ingredients**

- Instability
- Moisture
- Lifting Mechanism
- Wind Shear








#### **Cold air versus Warm air**



Same size air parcels



Warm air molecules are actively moving around limiting the number of molecules that an air parcel can hold. With less molecules per area, it is lighter.

Cold air parcel packs in a lot of molecules. There is less movement. With more molecules per area, this air is heavier and denser.







#### **Atmospheric Instability**

#### **RELATIVELY cold, dense air**

**RELATIVELY** warm air, less dense

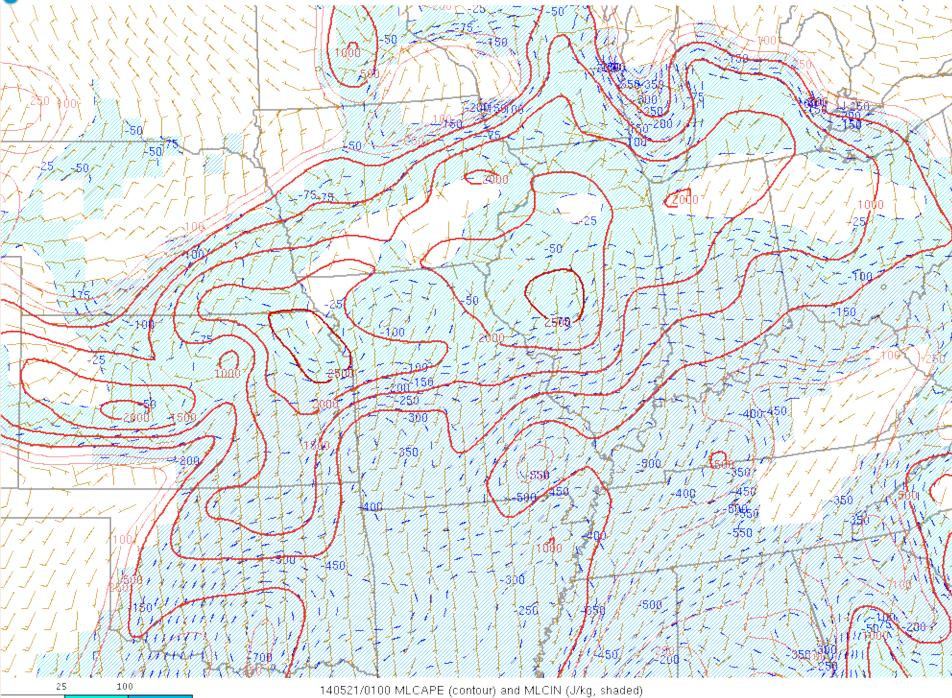


A measure of instability: Convective Available Potential Energy (CAPE)



- A measure of potential energy available in the air because of buoyancy
- CAPE 500 to 1000 J/kg produces thunderstorms, perhaps severe.
- CAPE 1000 to 2500 J/kg More likely to produce severe thunderstorms and at times even tornadoes.
- CAPE > 2500 J/kg major severe weather outbreaks, including tornadoes and major wind damage events.
- The higher value the more energy available and the higher potential for severe weather!

#### Mesoscale Analysis Data





## Instability = Updraft Strength = Strength of Storm



- Leads to Updraft in a storm
- Stronger the instability, the stronger the updraft.
- The stronger the updraft the more powerful the storm.
- Ordinary thunderstorms
  - 30-50 mph updrafts
  - Severe thunderstorms
    - 50-70 mph updrafts
    - Supercells
      - > 100 mph!!!





## **Thunderstorm Ingredients**

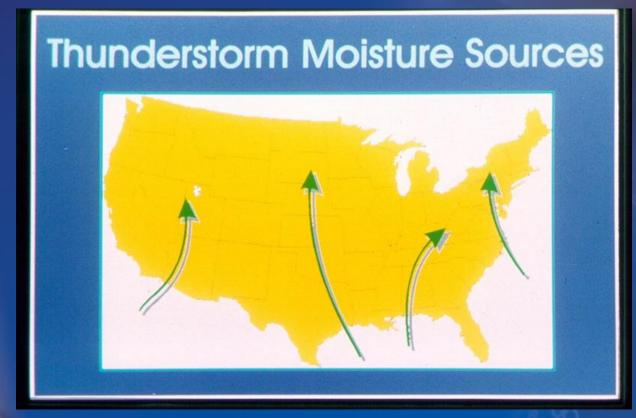
- Instability
- Moisture
- Lifting Mechanism
- Wind Shear



## **Moisture- next ingredient**



- Moisture
- Increases Instability
- Increases updraft strength





## How does Moisture Increase Instability?



#### Dry air versus Moist air

Molecule		Weight
Nitrogen (N <sub>2</sub> )	78% of air	28
Oxygen (O <sub>2</sub> )	21% of air	32
Water Vapor	H <sub>2</sub> O	18

Water vapor is lighter than air!



How does moisture increase updraft strength?



- When moisture condenses to form clouds heat is released.
- This heat also adds to the instability.

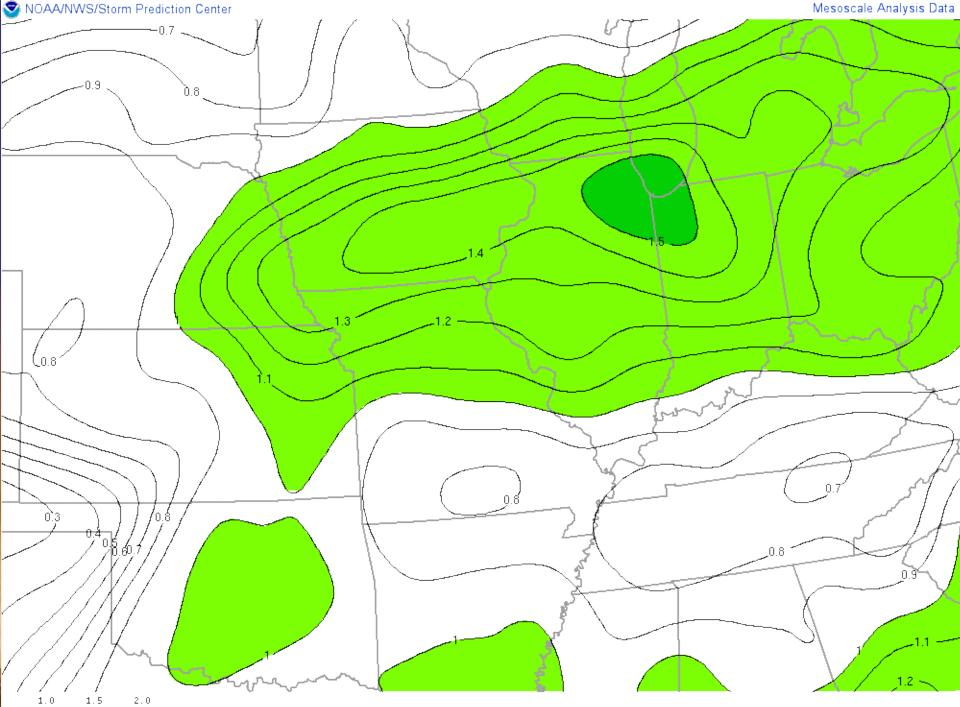








- How much water is in the atmospheric column above you?
- Measured in inches.
- Generally 1-2 inches is needed for thunderstorms.
  - > 2 inches could mean flash flooding.



140521/0200 precipitable water (in) lowest 400 mb





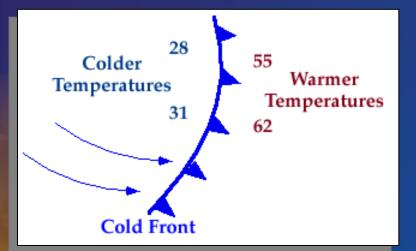
## **Thunderstorm Ingredients**

- Instability
- Moisture
- Lifting Mechanism
- Wind Shear




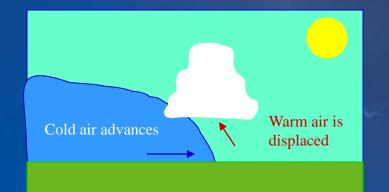
#### **Cold Front**





Colder air is denser than the warm air ahead of the front. The warmer air is forced to rise up. If the air is unstable, it will keep rising. Cold fronts often initiate lines of showers and thunderstorms.

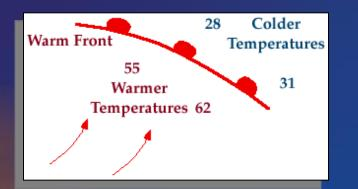




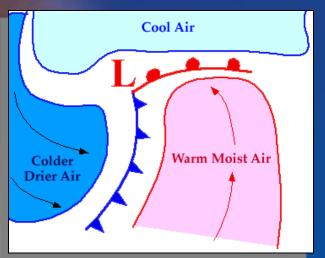


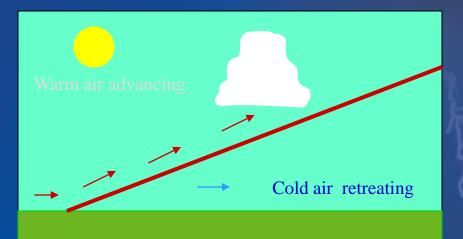
#### Warm Front





Again, the colder air is denser than the warm air. As the warm air encounters the cold air, it is forced to rise up and over. If the air is unstable, showers and thunderstorms can form.







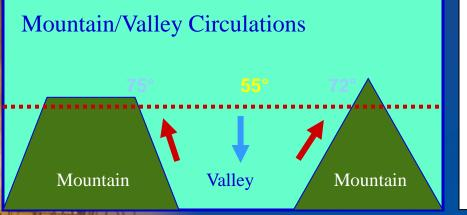
#### Mountains



#### Lift

- Mountains are a barrier
- Heat up more than air over valley





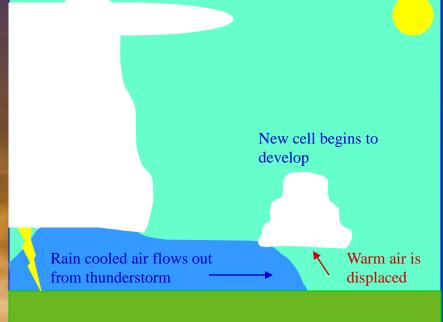


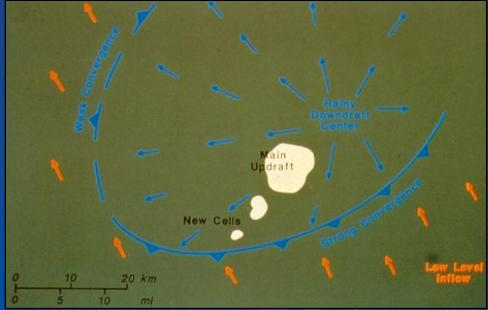


### **Thunderstorm Outflow**



Cool air flowing out of a thunderstorm acts like a cold front. The rain cooled air displaces the warm air beginning the development of a new storm.









## **Thunderstorm Ingredients**

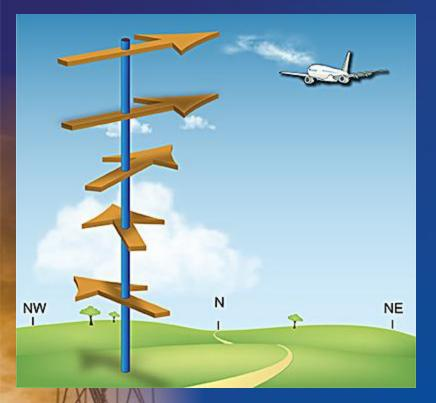
- Instability
- Moisture
- Lifting Mechanism
- Wind Shear



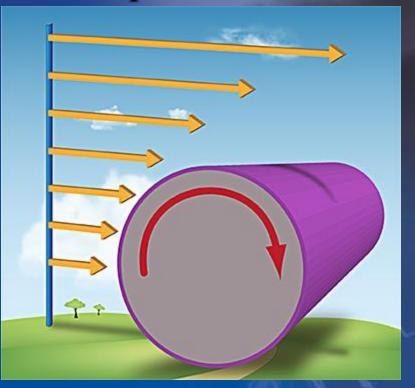




#### **Directional Shear**



#### **Speed Shear**



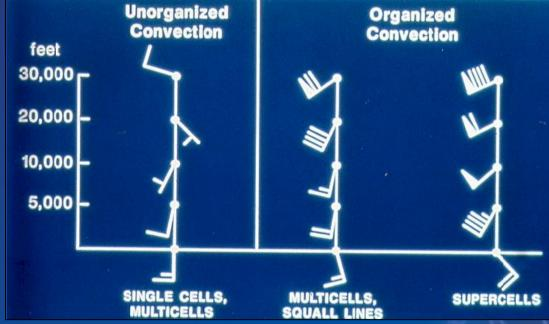
#### Wind Shear





# Instability determines how strong the storm will be.

## Wind shear Determines the type of severe weather



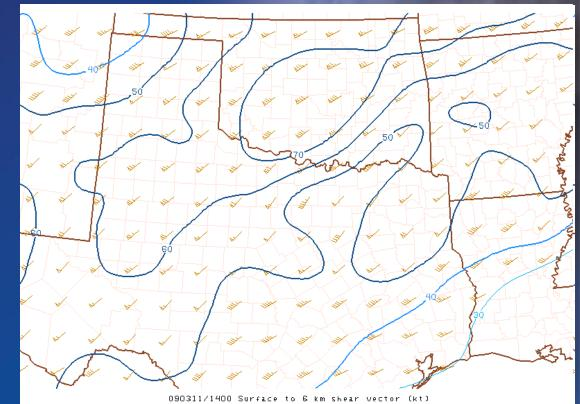
High instability and <u>high wind shear</u> = trouble!!



## **Measurements of Shear**

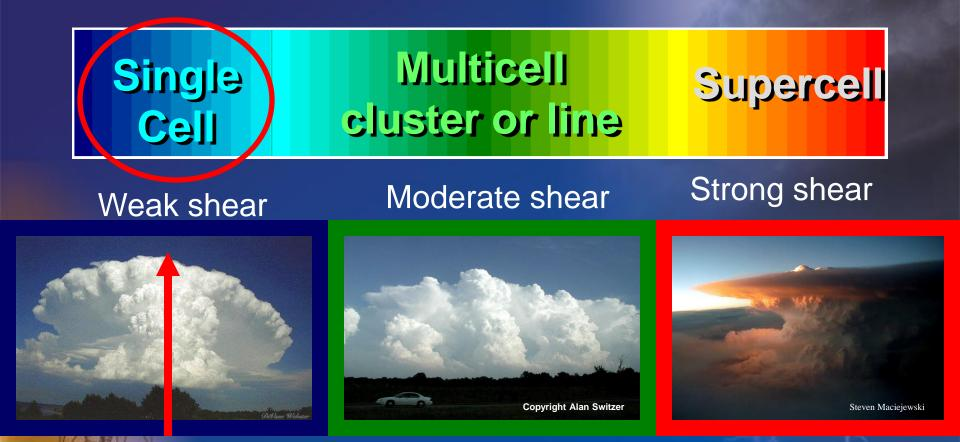


- Subtract wind speed and direction from 6 km to sfc
- 0-6 km shear commonly used
- Values greater than 35 knots favorable
- Values greater than 50 knots serious
- Values greater than 75 knots dangerous







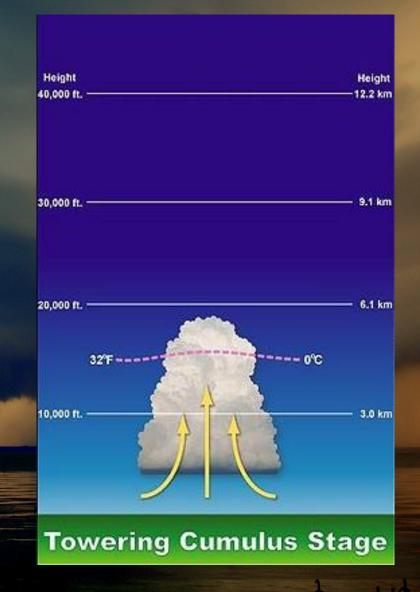


Updraft Strength or Instability determines how severe the storm is. Shear determines type and how long the storm survives.



## **Thunderstorm Life Cycle**

- <u>Developing Stage</u> (towering cumulus).
- Updraft begins.
- Storm begins to produce precipitation in the upper portion of the cloud.
- Think of this as a "baby" storm.



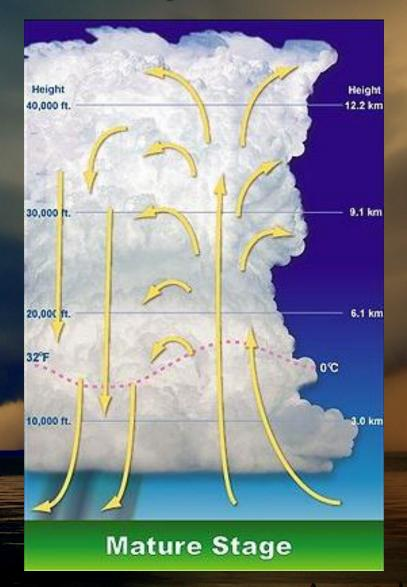




#### **Thunderstorm Life Cycle**

#### Mature Stage.

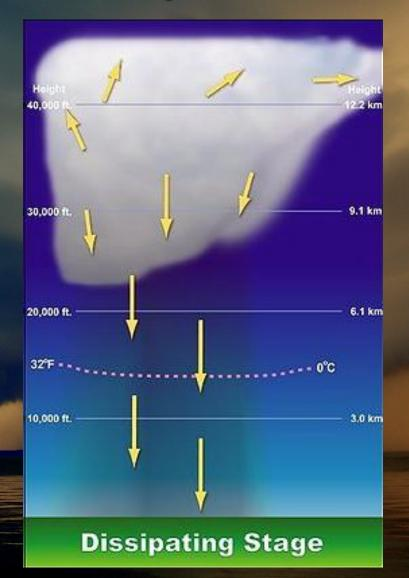
- Updraft/downdraft coexist.
- Downdraft reaches the ground (rain, wind, hail).
  - Tornadoes possible (most likely rain free area far right).





#### **Thunderstorm Life Cycle**

- Dissipating Stage.
- Downdraft is dominating.
- Lose favorable warm/moist inflow (fuel) for the storm to maintain itself.

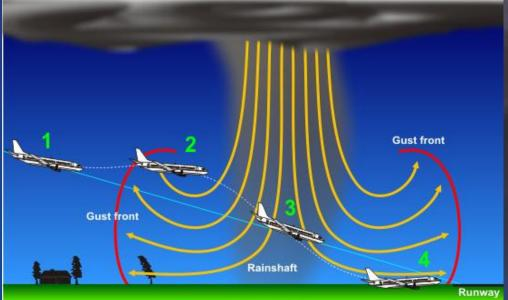




#### Intense Downdrafts: Downbursts



- Intense downdrafts lead to downbursts
  - Macroburst (>2.5 mi)
  - Microburst (< 2.5 mi)</li>
  - Drier air is entrained into the storm in the mid-levels
  - Evaporation causes a cold ball air which then descends and accelerates to the ground




# Downburst damage can sometimes look very similar to tornado damage!









Updraft Strength or Instability determines how severe the storm is. Shear determines type and how long the storm survives.

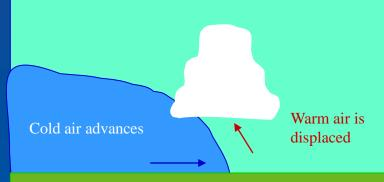


## **Squall Lines or Multicell Lines**

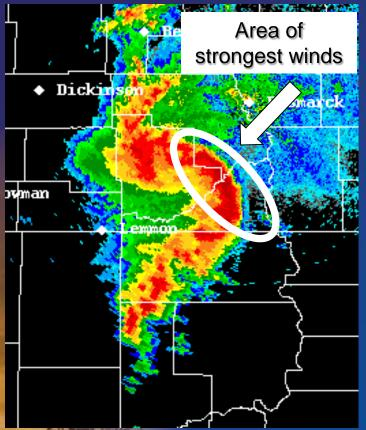




- Lift mechanism (such as a cold front) is usually the initiator
- Often have winds greater than 50 mph up at 5000 feet pushing the storms



# Squall lines and multicell storms occasionally develop the appearance of a "bow echo.



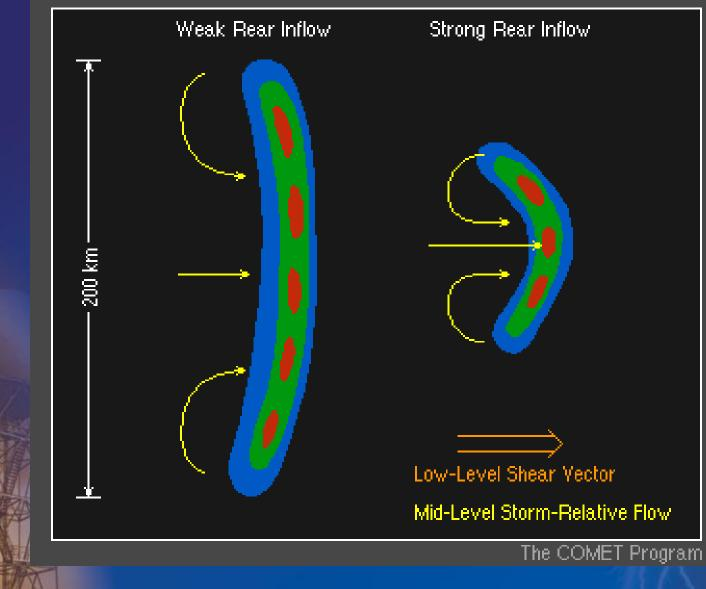


Bow echoes are usually associated with an axis of enhanced winds that create straight-line wind damage at the surface.



Effects of Line-End (Bookend) Vortices on Rear-Inflow Jet at t ~ 3-5h









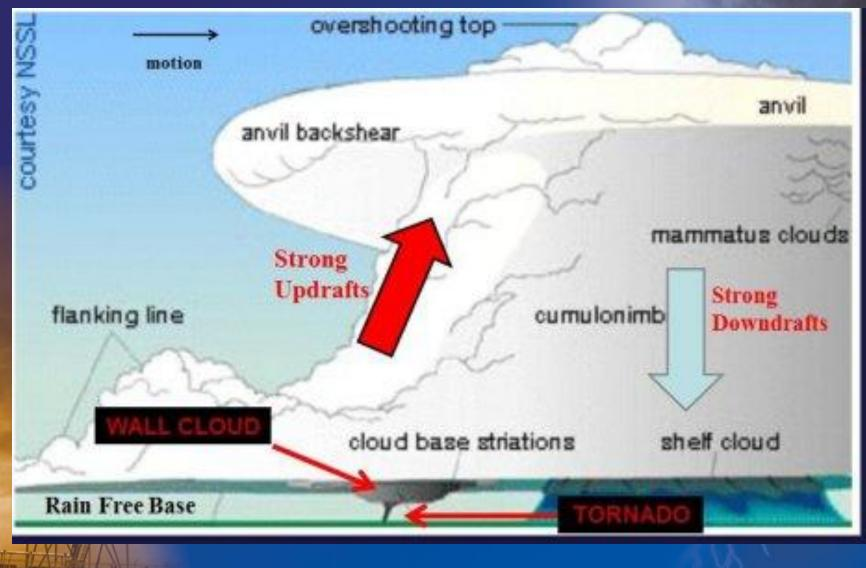
#### Multicell Single **Supercell** cluster or line Cell Strong shear Moderate shear Weak shear Copyright Alan Switzer Steven Maciejewsk

Updraft Strength or Instability determines how severe the storm is. Shear determines type and how long the storm survives.







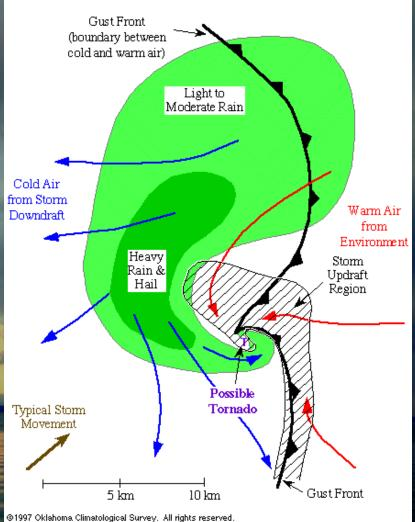





#### Supercell from above, and on radar




Schematic of Surface Conditions Common with a Supercell Thunderstorm





Atlantic Beach EF-1 Tornado, November 13, 2018

#### "Hook Echo"



The Enhanced Fujita Scale

Tornadoes are classified according to the intensity of <u>damage</u> they cause to objects

SCALEMPHEF065-85EF186-109EF2110-137EF3138-167EF4168-199EF5200-234

#### EXPECTED DAMAGE

LIGHT MODERATE CONSIDERABLE SEVERE DEVASTATING INCREDIBLE

## **Tornado: Convergent Damage Path**

Notice the trees are laying in a converging or crisscross pattern.



Damage in Wayne county Illinois from an F3 tornado on 4/21/02





## When Should You Contact Us? Review

- Tornado or Funnel cloud (confirm rotation)
- Hail (any size)
- Wind damage- trees down, structural
- Flooding (closed roads, streams close to bankfull)
- Heavy rainfall (amounts of 2 inch or more in 24 hours or 2 inches in less than an hour).



@NWSMoreheadCity



5. CoCoRaHS

## Thanks for Your Interest!

HURRICANE EVACUATION ROUTE



www.weather.gov/newport

erik.heden@noaa.gov